RIVER MURRAY FLOW REPORT



Report #18/2016 Issued 10:00 am 20 May 2016

This supersedes the previous flow report issued by the Department of Environment, Water and Natural Resources (DEWNR) on 13 May 2016. The next flow report will be provided on Friday, 27 May 2016.

In this report, for ease of representation, large volumes of water are expressed in gigalitres (GL), while smaller volumes are expressed in megalitres (ML). One GL is equal to 1,000 ML.

FLOW OUTLOOK

The flow at the South Australian border is approximately 2.9 GL/day and will remain around this rate during the coming week. It comprises the normal May Entitlement Flow of 3 GL/day less deferred Entitlement Flow plus environmental water.

The flow over Lock 1 is approximately 2.2 GL/day and will remain around this rate during the coming week, depending on weather conditions and extractions.

It is important to note that flow forecasts in this advice are based on the information available at the time of preparation. They may change as new gauging information becomes available, or due to rainfall events or changed operations upstream. The forecasts will be revised as new information becomes available.

ENVIRONMENTAL WATER

During May 2016, the Commonwealth Environmental Water Holder (CEWH) and the Murray-Darling Basin Authority's *The Living Murray* are expected to provide up to 25 GL of environmental water to South Australia. The environmental water will provide in-channel, Lower Lakes and Coorong environmental and water quality benefits.

DEWNR is continuing discussions regarding additional environmental water to be delivered during the remainder of 2015-16 and 2016-17.

MANAGEMENT OF SOUTH AUSTRALIA'S DEFERRED WATER

The Murray-Darling Basin Authority confirmed that, on 1 May 2016, South Australia had 174.3 GL of deferred water in storage. Of this total, 113.1 GL is stored for critical human water needs and 61.2 GL for private carryover use in future dry years. Volumes stored are adjusted for net evaporation losses until delivered to South Australia.

DEWNR will continue to pursue opportunities to defer additional Entitlement Flow during 2015-16. Opportunities to defer and store water are considered on the basis of how Entitlement Flow is managed, plus operational flow objectives for water quality and weather conditions.

WATER ALLOCATIONS AND CARRYOVER

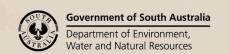
Water access entitlement holders will be provided with a minimum opening allocation of 36 per cent in 2016-17. Should the water resource availability improve from the current very dry conditions across the Murray-Darling Basin, then these improvements will be translated into improvements in water allocations.

Improvements to the opening water allocations will be announced through future River Murray Flow Reports, until 100 per cent water allocation is achieved.

The actual opening water allocation will be announced before 1 July 2016.

Carryover will be granted in 2016-17. Carryover can only be granted to eligible River Murray water access entitlement holders (up to a maximum of 20 per cent of entitlement volume). Eligibility criteria include:

- underuse in 2015-16; and
- final meter readings submitted to DEWNR by 31 July 2016.





If you don't have a water meter you may still be eligible for carryover but you must contact DEWNR by 31 July 2016.

Unused water allocations traded into South Australia in 2015-16 will also be included in determining 2015-16 underuse and eligibility for carryover in 2016-17.

All environmental water that is part of South Australia's Entitlement Flow (including water owned by CEWH, Murray-Darling Basin Authority's *The Living Murray*, and the South Australian Government) will be delivered and used by the end of 2015-16. Therefore no environmental water will be carried over into 2016-17.

MURRAY MOUTH

Dredging operations at the Murray Mouth commenced on 9 January 2015 to maintain connectivity (exchange of water) between the Coorong and the Southern Ocean.

Dredges are operating in the Tauwitchere and Goolwa Channels. At 15 May 2016, approximately 1,258,000 cubic metres of sand had been removed. The recent high wind and tide event that impacted on a number of jetties across South Australia also resulted in a significant volume of sand being transported into the Murray Mouth. The inflow of sand has resulted in a number of shallow zones in the Murray Mouth. Mariners are advised to follow all directions in the area and reduce speed as advised. The dredges will resume full operations for the next month to improve conditions at the mouth.

Mariners are reminded that navigation through the Murray Mouth is only permitted during daylight hours and that Exclusion Zones established around the dredging operations remain in place to ensure public safety. For more information refer to the Notice to Mariners at:

http://dpti.sa.gov.au/news/?a=247918

There is also a partial park closure in place for the northern tip of the Coorong National Park. For more information refer to the following:

http://www.environment.sa.gov.au/parks/Safety/Park_closures/141219-coorong-national-park

Signage has been installed at appropriate locations advising of Exclusion Zones.

Any boats navigating through the Murray Mouth area should proceed with caution due to sandbars being present at shallow depth. Boats equipped with echo sounders are strongly encouraged to regularly check depths and avoid travelling at low tide.

BARRAGE OPERATIONS AND WATER LEVELS IN THE LOWER LAKES

The water level in Lake Alexandrina is approximately 0.56 m AHD and in Lake Albert is approximately 0.60 m AHD. The difference in water levels is due to wind effects.

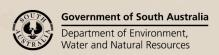
During the week ending 17 May 2016, total barrage releases were approximately 1.5 GL. The barrages are closed to minimise the risk of seawater entering Lake Alexandrina due to adverse conditions but will be re-opened when conditions improve. Fishways are operational to provide a fish passage between Lake Alexandrina and the Coorong.

SA Water will continue to operate the barrages to minimise any negative salinity impacts from reverse flow events.

Water levels and barrage operations are monitored closely by South Australian Government agencies, the Murray-Darling Basin Authority and Commonwealth Environmental Water Office.

WEIR POOL OPERATIONS (current)

The Lock 1 weir pool remains approximately 0.1m below the normal pool level of 3.2m AHD to enable engineering investigations to be undertaken at the weir.



WEIR POOL OPERATIONS (potential)

DEWNR is currently considering raising Locks 2 and 5 weir pools, during spring (August to October), above their normal operating range. This is a planned event, where any operation or activity will depend on potential flow to South Australia and the availability of environmental water across the Murray-Darling Basin.

Weir pool manipulations aim to reinstate some of the natural variability of water levels in the River Murray system, which have been lost due to river regulation. The manipulations will assist to improve lateral connectivity, health, resilience and biodiversity of the river channel, floodplain and wetlands. Weir pool manipulations are an increasingly common feature of routine river operations.

NAVIGATION ISSUES

Sandbars in the vicinity of the Murray Mouth may cause navigation hazards. Mariners are advised to navigate with caution when operating in the area. Sandbars are also present along sections of the River Murray, downstream of Locks 7 and 8 and in South Australia. All watercraft users should be aware of the risk of submerged navigation hazards, and should regularly check river depth.

WATER QUALITY – Algal Blooms

On 9 May 2016, New South Wales lifted the red alert warning for blue-green algae from Hume Dam to Yarrawonga Weir. The red alert warning for blue-green algae remains in place downstream of Yarrawonga to Lock 9 weir pool.

SA Water's monitoring results show that current levels of blue-green algae in South Australia do not represent a threat to use of River Murray water for irrigation. It is advisable to avoid contact with obviously green discoloured water or scum as it may cause skin irritations in some people. Samples collected in South Australia have been extensively tested for the presence of a range of known toxins and none were detected.

SA Water increases sampling whenever a water quality event is detected to allow for timely action. SA Water, SA Health and DEWNR have been monitoring the occurrence of blue-green algal blooms in Victoria, NSW and South Australia. SA Water uses the water quality data to continually adjust operations to minimise impacts to water treatment plants and other users located along the River Murray.

The Murray-Darling Basin Authority and the relevant South Australian Government agencies are regularly monitoring the situation. If the situation changes, advice will be provided to the community.

WATER TRADE CUT-OFF DATE

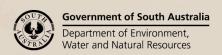
The South Australian Government has announced the introduction of a cut-off date for water access entitlement holders to receive guaranteed processing and determining of River Murray allocation trade applications for the 2015-16 water year.

The cut-off date is the third Friday in June. This means for 2015-16, water allocation trade applications received by 17 June 2016 are guaranteed to be processed within the same water year.

RIVER MURRAY UPDATE

The South Australian Government has launched the <u>River Murray Update</u> to deliver the latest news, information and announcements about the River Murray and Basin Plan implementation in South Australia straight to your inbox. The <u>River Murray Update</u> dated May 2016, as well as previous editions, are <u>now available</u>.

To stay informed on the issues that affect you, and show your support for a healthy, working River Murray, you can subscribe to the *River Murray Update* here.



RIVER MURRAY WATER LEVELS

Below is a table of River Murray water levels at a number of locations from Lock 10 (near Wentworth) to Murray Bridge.

River Murray Water Levels on 18 May 2016

Location	River km	Normal	Current Level	1974 Flood	1993 Flood	2011
		Pool Level	Levei	Level	Level	High Water Level
		Levei	(m AHD)	(m AHD)	(m AHD)	(m AHD)
Lock 10	825.0	30.80	30.80	33.81	33.32	32.28
Lock 9 Kulnine	764.8	27.40	27.41	30.03	29.44	28.80
Lock 8 Wangumma	725.7	24.60	24.59	27.60	27.19	26.79
Lock 7 Rufus River	696.6	22.10	22.11	25.70	25.24	24.92
Lock 6 Murtho	619.8	19.25	19.19	21.03	20.50	20.11
Renmark	567.4	=	-	18.54	18.04	17.38
Lock 5	562.4	16.30	16.32	18.07	17.50	17.05
Lyrup	537.8	-	-	16.85	16.26	15.68
Berri	525.9	_	13.24	15.81	15.74	15.16
Lock 4	516.2	13.20	13.24	15.65	15.08	14.75
Loxton	489.9	-	9.97	15.05	14.12	13.42
Cobdogla	446.9	-	-	13.44	12.38	11.52
Lock 3	431.4	9.80	9.81	13.16	12.02	10.93
Overland Corner	425.9		6.17	12.73	11.58	10.27
Waikerie	383.6	-	6.24	11.26	10.24	9.06
Lock 2	362.1	6.10	6.12	10.28	9.30	8.25
Cadell	332.6	-	3.15	9.17	8.08	6.82
Morgan	321.7	=	3.15	8.85	7.65	6.20
Lock 1 Blanchetown	274.2	3.20	3.10	6.81	5.38	4.42
Swan Reach	245.0	0.75	0.50	6.06	4.51	3.09
Mannum PS	149.8	0.75	0.56	3.15	1.90	1.46
Murray Bridge	115.3	0.75	0.53	2.06	1.26	1.21

Note that the above water levels may be affected by local wind conditions.

FURTHER INFORMATION

The WaterConnect website is South Australia's comprehensive water information portal and can be accessed at:

http://www.waterconnect.sa.gov.au

Up-to-date River Murray salinity, flow and water level information can be accessed at the Department of Environment, Water and Natural Resources, SA Water and Murray-Darling Basin Authority websites:

https://www.waterconnect.sa.gov.au/Systems/RTWD/Pages/Default.aspx

http://www.sawater.com.au/SAWater/Environment/WaterProofingAdelaide/TheRiverMurray/RMOU/Dailyflow.ht m

http://livedata.mdba.gov.au/

The Department of Environment, Water and Natural Resources has published a series of inundation maps for the River Murray. They are available at:

https://www.waterconnect.sa.gov.au/Systems/RMIM/SitePages/Home.aspx

Information on the management of acid drainage water in the Lower River Murray can be accessed at:

http://www.epa.sa.gov.au/environmental info/water quality/programs/acid sulfate soils/lower river murray reclaimed irrigation area Imria

Details of river height and rainfall information in the River Murray within Victoria and New South Wales are available at the Bureau of Meteorology website: http://www.bom.gov.au/vic/flood

Information provided by the Commonwealth Environmental Water Office can be accessed at:

www.environment.gov.au/ewater/southern/murray/lower-murray.html

Information on The Living Murray can be accessed at:

http://www.mdba.gov.au/managing-water/environmental-water/delivering-environmental-water/living-murray-program

Department of Environment, Water and Natural Resources

http://www.environment.sa.gov.au/Home

Information provided by the Department of Transport, Energy and Infrastructure on boat licences, registering motor boats, owning and operating water craft, and boat and marine safety can be accessed at:

www.sa.gov.au/boatingmarine

ID	RM-Flow-Report-20160520		
Classification	Public I2 A2		
Issued	20 May 2016		
Authority	DEWNR		
Master Document Location	Q:\OMP\RM REM\02 RM Ops\04 Communications\Flow Advices\2015-16		
Managed and Maintained by	River Murray Operations		
Author	River Murray Operations		
Reviewer	Director River Murray Operations, Strategy and Advice		

